


VIEW 1. Looking south east from North Gare Sands (Teesmouth National Nature Reserve)




VIEW 2. Looking south from Teesdale Way across Paddy's Hole Marina



VIEW 3. Looking south from South Gare Breakwater across Bran Sands (Saltholme Nature Reserve)







VIEW 4. Looking south west from dunes at South Gare Breakwater across Bran Sands



VIEW 5. Looking west from Teesdale Way near Warrenby


Note: lines on photographs indicate approximate horizontal extent of scheme within view but do not illustrate conveyor height.



VIEW 6. Looking south west from A1085







VIEW 7. Looking south from West Coatham Lane



VIEW 8. Looking west from rear of Broadway West (Dormanstown)



VIEW 9. Looking west from public open space off Hobson Avenue (Dormanstown)








VIEW 10. Looking north west from Wilton Avenue (Dormanstown)



VIEW 11. Looking north east along A1085 from southern cycleway (north of Lord McGowan Bridge)



VIEW 12. Looking north east along A1085 from northern cycleway (north of Lord McGowan Bridge)







VIEW 13. Looking west from northern cycleway on A1085 at Lord McGowan Bridge



VIEW 14. Looking south east from southern cycleway on A1085 at Lord McGowan Bridge



VIEW 15. Looking north from northern cycleway on A1085 at Lord McGowan Bridge







VIEW 16. Looking north and west from near bridleway 116/9/2 (Teesdale Way)



VIEW 17. Looking north and west from near footpath 116/31/2



VIEW 18. Looking north from Eston Nab (northern rock outcrop)







VIEW 19. Looking north from Eston Nab (southern rock outcrop)



VIEW 20. Looking east from A178 near Greatham Creek (and near Teesmouth National Nature Reserve visitor car park



VIEW 21. Looking west from West Coatham Lane/ Broadway West (Dormanstown)







VIEW 22. Looking west from Hutton Grove (Dormanstown)



VIEW 23. Looking north west from Hobson Avenue (Dormanstown)

